

ASX ANNOUNCEMENT

25 January 2023

Roe Hills Project, Eastern Goldfields, WA

Highly promising lithium anomaly with mapped pegmatites

The new anomaly sits along-strike of Global Lithium's Manna deposit

Highlights

- New lithium anomaly, named Crystal Palace Prospect, identified 5km alongstrike of Global Lithium's (ASX:GL1) Manna Li-Ta deposit
- The anomaly is coincident with newly-identified pegmatites
- The new anomalies were identified as part of a 6,000-sample geochemical programme still underway at the northern half of Kairos' large Roe Hills tenement package
- The program will provide a reliable foundation dataset for lithium, gold and nickel targeting
- Exploration is focused on the western side of the fertile Cardunia Syenogranite pluton which is interpreted as the source of spodumene-bearing pegmatites on its flanks including the Manna deposit (32.7 Mt @ 1.0% Li₂O) on its northern flank (ASX:GL1) and confirmed spodumene-bearing pegmatites on its south-east flank (ASX:ALY)
- The Black Cat lithium anomaly defined by soil sampling¹ is a consistent 2,600m-long Li-Cs-Be anomaly on the western flank of the Cardunia Syenogranite that will undergo infill geochemical sampling ahead of RC drilling
- Kairos holds 353 km² of contiguous licences in the Roe Hills area with a number of lithium anomalies that are being followed up in the current programme ahead of drilling
- Strongly anomalous gold geochemistry also identified with values up to 143 ppb Au
- Heritage agreement negotiations with Native Title claimants underway

_

¹ KAI ASX announcement entitled 'Extensive lithium and pathfinder elements anomaly defined at Roe Hills Project – East Kalgoorlie'



Kairos Managing Director, Dr Peter Turner said: "There are now multiple discoveries of spodumene-bearing pegmatites around the Cardunia Syenogranite.

"Kairos can confirm a new lithium soil anomaly with coincident pegmatites at 'Crystal Palace' along strike from the Manna Li-Ta deposit in an area that has never been explored for lithium.

"We know that this area is fertile for spodumene-pegmatites in the shadow of the Manna Lithium deposit, and our 2.6 km-long Black Cat soil anomaly, which comprises coincident lithium, caesium, beryllium and tin, shows huge promise to be a Manna-lookalike to add to the target at Crystal Palace.

"Around 6,000 deep soils are being collected as part of this programme in the Roe Hills North area. This is the first step in generating a significant and reliable foundation dataset in the hunt for new lithium, gold, nickel-cobalt deposits over an area which has yet to be thoroughly sampled.

"We are reviewing a draft heritage protection agreement from the Native Title claimant which will provide an operating framework to pursue drilling activities over all lithium, gold and base metal anomalies we discover".

Kairos Minerals Ltd (ASX: KAI "Kairos" or "the Company") is pleased to report the first 572 results of a 6,000 sample deep soil sampling at its 100%-owned Roe Hills Project.

Roe Hills is 100km east of Kalgoorlie, WA and is nestled within a new spodumene-bearing pegmatite province hosting the Manna Li-Ta project (**Figures 1 & 7**).

The programme has already uncovered two 400m long lithium anomalies which collectively have been labelled the Crystal Palace Prospect. This prospect sits in the northeast corner of the Roe Hills tenements 5km along-strike to the SW of Global Lithium's (ASX:GL1) 32.7 Mt @ 1.0% Li_2O Manna lithium-tantalum deposit (**Figures 1, 2 & 7**).

The Crystal Palace prospect is coincident with mapped, multiple pegmatites that strike northeast or northwest. The mapped pegmatites are 2m to 10m+ wide, are extremely coarse-grained and contain green feldspars (amazonite-microcline), quartz, white mica, biotite and white feldspars (**Figures 3 & 4**). At this stage it is unknown if lithium minerals occur within these pegmatites but rock samples have been submitted for chemical analysis. Further exploration, especially drilling, will determine the source of the surface lithium.

Deep soil samples are collected using a Kanga post-hole configuration with samples collected from a nominal 1m depth. The sampling procedure is very low-impact and ensures no contamination from surface effects and increases the possibility of collecting a quality geochemical sample that is



more likely to avoid highly-transported surface alluvium. Samples are sieved to -80 mesh and sent to Intertek for 4-acid digest and low-level multi-element and gold analysis by ICP-MS (4A-MS48). Previous soil sample results over parts of the northern Roe Hills tenement package announced to the ASX on 9 November 2022 (see KAI ASX announcement entitled 'Additional significant lithium targets identified at Roe Hills Project, Eastern Goldfields, WA') were surface soil samples that could have potentially included highly transported alluvium. These anomalies that will be followed-up by current deeper soil sampling that will determine whether the anomalies reflected buried *in-situ* mineralisation or highly transported anomalies.

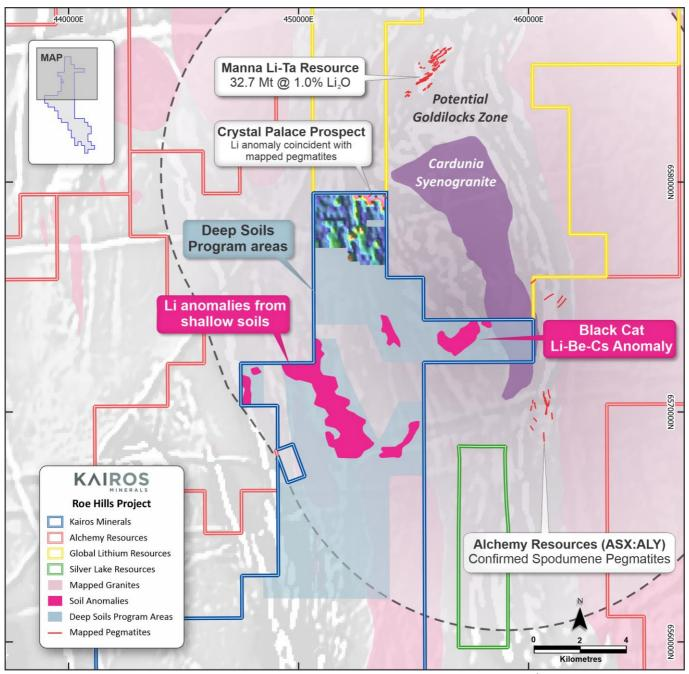


Figure 1. Kairos lithium anomalies at the northern half of the Roe Hills project (see **Figure 2** for more detail) showing the position of Manna Li-Ta deposit and Alchemy Resources' Cherry-Hickory pegmatites. The planned new deep soil sampling areas are shown in grey.



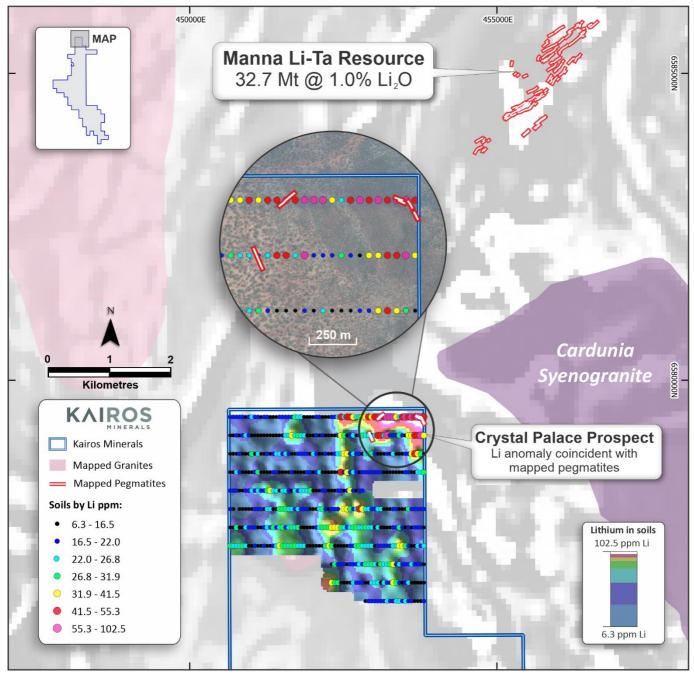


Figure 2. Deep soil geochemical results over the Crystal Palace Prospect over a black & white magnetic image. Location of the Manna Li-Ta deposit shown.






Figure 3. Amazonite-microcline-bearing coarse-grained quartz, white mica + biotite mica pegmatite at Crystal Palace Prospect. Unknown if spodumene minerals are present.





Figure 4. Amazonite-microcline-bearing coarse-grained quartz, white mica + biotite mica pegmatite at Crystal Palace Prospect. Unknown if spodumene minerals are present.

Many additional granitic bodies occur within the planned deep soil programme area (**Figure 1**) targeting lithium occurrences that are so often found on the margins of granites, but also targeting gold and base metals that are known to be scattered throughout the large tenement area (**Figure 6**).

Crystal Palace has also yielded a gold anomaly across two lines of sampling that are 300m apart (actual anomaly is 360m long)(**Figure 5**). The anomaly in the northeast corner of the licence, defined by 73 and 143 ppb Au, will be infilled and reviewed as a significant drill target once the deep soil programme has been completed in Q1, 2023.



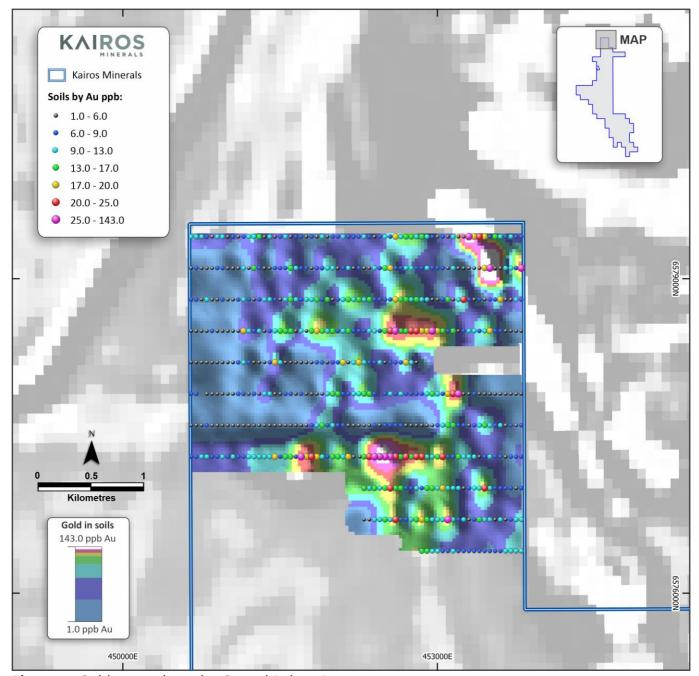


Figure 5. Gold anomaly at the Crystal Palace Prospect.

Drill-ready gold and nickel-cobalt mineralisation targets exist all along the Roe Hills tenements and a review of the current database is underway to target the highest priority targets.

Further deep soil results will be routinely announced to the ASX.



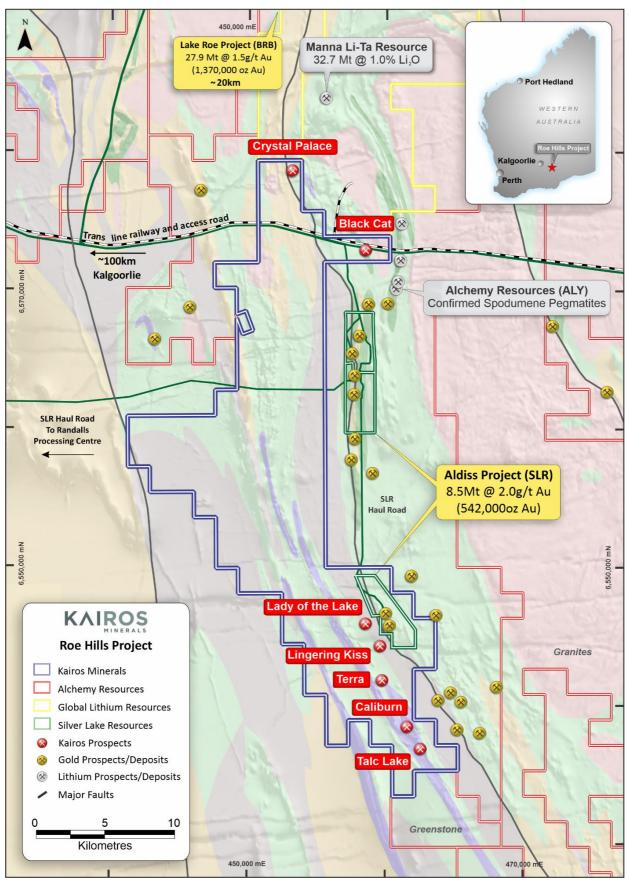


Figure 6. Kairos' lithium & gold prospects over the Roe Hills area overlain on a simplified geological-magnetic image highlighting interpreted granites. Lithium and gold mines/advanced projects with resources are shown.



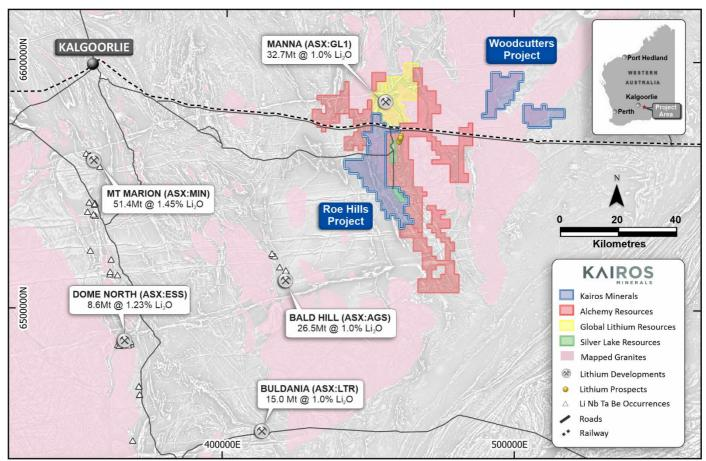


Figure 7. Kairos' tenements in relation to neighbouring companies over the Roe Hills area overlain on a magnetic image highlighting interpreted granites. Lithium mines and advanced projects with resources are shown with quoted resources.

A table of results of significant lithium (and associated elements) and gold & base metals are shown in **Table 1**.

Sample_ID	Easting	Northing	Depth	Au	Li	Cs	Ta	Ве	Sn	Cu	Pb	Zn	Ni	Co
	MGA51	MGA51	m	ppb	ppm	ppm	ppm	ppm	ppm	ppm	ppm	ppm	ppm	ppm
RHA10020	451600	6579400	1	6	17.7	1.51	0.33	0.7	1.1	19.5	5.1	47	116.9	28.1
RHA10027	451950	6579400	0.5	5	9.5	1.64	0.57	1	1.6	129.1	5.5	136	45.9	12.6
RHA10033	452250	6579400	1	9	10.6	1.14	0.37	0.69	0.9	44.3	5.6	55	127.7	22.6
RHA10037	452450	6579400	1	8	54.1	7.34	0.77	2.5	2.1	83	14.2	92	141.5	31.6
RHA10039	452550	6579400	1	7	55.3	7.98	0.7	2.83	2	79.2	12.7	77	150.9	34.2
RHA10040	452600	6579400	1	19	54.4	7.78	1.01	2.74	2	85.3	12.8	79	149.4	33.3
RHA10041	452650	6579400	1	10	39.1	5.43	0.59	2.22	1.7	72.1	10.7	65	109.6	27.7
RHA10046	452900	6579400	1	10	44.1	4.12	0.45	1.88	1.5	61.8	9.9	60	77.3	21.2
RHA10048	453000	6579400	0.6	6	45.5	4.97	0.42	1.64	1.1	58.9	4.5	45	162.9	30.9
RHA10049	453050	6579400	0.2	9	43.8	8.41	0.43	2.05	1.4	83	7.2	79	84.9	24.3
RHA10050	453100	6579400	0.2	5	67.4	6.38	0.7	3.33	1.9	81.2	11.3	97	99.8	44.2
RHA10051	453150	6579400	0.4	13	52.8	6.25	0.34	3.21	1.4	144.8	7	55	94.5	69.6
RHA10052	453200	6579400	1	3	90.9	9.76	0.24	1.08	0.6	30.2	4.5	39	23.9	12.7
RHA10053	453250	6579400	0.4	3	56.7	3.04	0.79	2.16	1.4	43	8	59	46	35
RHA10054	453300	6579400	0.5	73	102.5	2.56	0.34	11.44	2.3	299.5	9.5	40	197.7	31.2



Sample_ID	Easting	Northing	Depth	Au	Li	Cs	Ta	Ве	Sn	Cu	Pb	Zn	Ni	Со
	MGA51	MGA51	m	ppb	ppm	ppm	ppm	ppm	ppm	ppm	ppm	ppm	ppm	ppm
RHA10055	453350	6579400	1	19	38.1	1.94	0.51	1.41	0.7	142	4.9	52	611.5	71
RHA10056	453400	6579400	1	23	23.2	5.12	0.5	1.68	1.1	68	5.7	51	196.4	27.4
RHA10057	453450	6579400	1	18	44.1	15.49	0.39	4.08	1.9	76.7	6	52	175.2	25.9
RHA10058	453500	6579400	0.4	7	72.3	2.94	0.54	1.5	1.3	94.5	5.9	94	111.9	48.7
RHA10059	453550	6579400	1	16	42.2	4.74	0.68	2.44	1.7	112.3	10.8	68	99.4	35.6
RHA10060	453600	6579400	1	12	81.4	17.77	0.55	4.68	2	119	12.1	66	117.3	33
RHA10061	453650	6579400	1	9	52	4.21	1.66	4.31	1.9	103.5	10.7	63	96.1	32.9
RHA10062	453700	6579400	1	11	70.8	4.45	2.58	5.19	2	124.3	15.5	62	116.1	39.5
RHA10063	453750	6579400	1	9	92.1	7.51	1.07	6.87	2.2	182.4	12.2	51	132.3	42.3
RHA10064	453800	6579400	1	8	49.6	3.07	0.69	3.34	1.7	163.3	8.9	50	120.9	38.9
RHA10083	451550	6579100	1	9	24.6	3.04	1.74	1.09	1.7	35.2	5.9	73	42.5	17.3
RHA10086	451700	6579100	0.5	8	25.9	2.49	2.26	1.06	1.2	48.9	7.9	56	59.4	17.6
RHA10094	452100	6579100	0.5	9	13.2	1.97	1.72	0.92	1.5	41.6	7.1	54	47.8	10.9
RHA10099	452350	6579100	1	4	13.4	3.18	0.38	0.68	1.2	52.8	5.2	61	166.3	24.8
RHA10101	452450	6579100	1	8	41.4	5.26	0.62	2.04	1.9	65.1	11.7	81	116.8	27.7
RHA10108	452800	6579100	1	9	28.2	6.77	0.52	1.63	1.4	61.3	9.8	92	87.5	22.1
RHA10109	452850	6579100	1	7	24.8	6.34	0.42	1.42	1.1	43.1	7.5	66	90.7	25.4
RHA10111	452950	6579100	1	7	19.2	9.66	0.35	0.77	0.8	39.3	4.6	53	78.8	16.4
RHA10113	453050	6579100	1	7	54.2	4.52	0.29	0.91	1	59.6	4.8	60	58.7	25.1
RHA10114	453100	6579100	1	5	45.9	6.7	0.49	1.72	1.3	63.2	7.5	70	79.5	35.7
RHA10116	453200	6579100	1	4	59.3	6.54	0.27	2.33	1.6	64.8	4.9	56	56.9	24
RHA10117	453250	6579100	1	1	17.5	2.62	0.25	0.73	1.3	90.9	5.3	93	68.7	33.3
RHA10119	453350	6579100	0.5	6	17.6	2.79	0.31	0.59	0.7	112	5.6	44	72.7	17.1
RHA10120	453400	6579100	1	5	31.9	3.16	0.45	1.14	1.3	104.2	9.7	51	71.9	38.2
RHA10121	453450	6579100	1	18	19.6	2.92	0.47	0.87	1	123.4	8.3	67	51.9	30.8
RHA10122	453500	6579100	1	143	15.1	3.93	0.56	0.76	0.9	69.8	7	57	50	26.7
RHA10123	453550	6579100	1	5	38.9	4.02	2.02	0.68	0.8	156.4	9	45	94.7	36.5
RHA10124	453600	6579100	1	3	32	13.2	0.91	1.26	1.8	68.4	11.6	92	270	48.8
RHA10125	453650	6579100	1	10	45	30.57	0.61	1.44	1.7	106.3	10.7	118	167.3	48.8
RHA10126	453700	6579100	1	13	46.3	4.68	0.79	2.59	1.8	89	13.2	66	99.6	28.3
RHA10127	453750	6579100	1	9	56.5	6.32	1.18	3.68	2.3	130.4	15.8	79	120.6	37.9
RHA10128	453800	6579100	1	40	39.9	3.49	0.53	6.12	2	203.9	8.9	69	137.1	44.9
RHA10131	450750	6578800	1	4	15.5	7.02	0.42	0.74	1.2	50.1	9.4	57	59.9	12.1
RHA10132	450800	6578800	0.3	10	21.2	5.76	0.6	1.36	1.5	54.4	14.4	65	64	13.3
RHA10136	451000	6578800	1	4	30.8	4.73	0.71	1.43	2.1	58.8	16.4	96	94.3	19.6
RHA10138	451100	6578800	1	7	22.5	2.42	0.37	0.58	0.7	139	3.9	73	127.6	48.7
RHA10140	451200	6578800	1	7	14.4	10.26	0.41	0.63	1.3	81.2	4.6	41	36.1	12.8
RHA10141	451250	6578800	1	6	17.9	10.53	0.57	1.07	1.2	20.1	5	37	40	14.8
RHA10144	451400	6578800	1	11	22.7	2.82	0.6	1.08	2.5	29.8	10.6	38	42.5	16.6
RHA10148	451600	6578800	1	14	18.6	8.19	0.75	0.76	1.4	28.4	5.5	30	28.1	9
RHA10156	452000	6578800	1	6	26.1	2.24	0.92	1.22	3	19.7	7.3	47	33.8	13.6
RHA10164	452400	6578800	1	9	23.7	10.18	0.49	1.08	1.4	41.9	5.4	82	56.9	18
RHA10167	452550	6578800	1	9	39.9	6.04	0.62	1.81	2	64.5	13.2	85	106.1	27.2
RHA10175	452950	6578800	1	6	27.8	5.14	1.79	1.36	1.4	57.2	9.3	80	96.3	25.4



Sample_ID	Easting	Northing	Depth	Au	Li	Cs	Ta	Be	Sn	Cu	Pb	Zn	Ni	Co
	MGA51	MGA51	m	ppb	ppm	ppm	ppm	ppm	ppm	ppm	ppm	ppm	ppm	ppm
RHA10177	453050	6578800	1	7	14.7	2.09	0.41	0.63	1.2	70.8	6.5	108	56.2	16
RHA10178	453100	6578800	1	14	13.5	1.58	1.19	0.48	1	68.8	5.2	70	60.5	24.7
RHA10181	453250	6578800	0.5	23	15.9	2.26	0.34	0.88	0.8	64.9	6	47	68.1	19.4
RHA10182	453300	6578800	1	9	24.3	3.8	0.46	1.09	1.3	85	9.1	105	98.8	31.6
RHA10183	453350	6578800	0.5	6	12.8	2.27	0.36	0.52	1	85.3	6.9	170	68.9	30.5
RHA10184	453400	6578800	1	8	15.1	6.08	0.41	0.68	1.1	91	6.7	95	78	29.4
RHA10186	453500	6578800	0.3	8	17.7	2.99	0.43	0.77	1	95	8.6	75	98.4	26.4
RHA10188	453600	6578800	0.7	19	32.3	3.48	1.87	1.66	1.4	76.2	10.6	69	126.2	38.3
RHA10189	453650	6578800	0.4	5	42.4	3.45	2.35	1.73	1.6	68.7	11.6	64	131.2	35.5
RHA10190	453700	6578800	0.4	6	39.3	3.42	1.46	1.78	1.6	73.4	12	71	137.9	32.6
RHA10193	450650	6578500	1	4	15.3	11.69	0.5	0.7	1	37.4	5.9	53	44.8	12.6
RHA10195	450750	6578500	1	2	24.5	27.61	0.52	0.94	1.2	37.3	6	71	95	23.1
RHA10196	450800	6578500	1	4	16.6	15.37	0.39	0.73	1	61.3	6.4	133	85.7	16.7
RHA10197	450850	6578500	1	7	14.2	12.31	0.4	0.84	1.2	45.8	14.4	60	55.5	12.1
RHA10200	451000	6578500	1	4	12.7	10.18	0.42	0.8	1.1	48.9	6.1	58	69.9	15.9
RHA10201	451050	6578500	0.4	5	20.4	6.38	0.63	1.11	1.8	47.5	11.8	70	63.5	15.8
RHA10202	451100	6578500	1	4	27.8	4.92	0.68	1.27	2.1	55	15.8	82	93.3	23.1
RHA10203	451150	6578500	1	19	11.3	3.25	1.03	0.83	1	30.2	4.6	30	36.8	11.4
RHA10206	451300	6578500	0.6	12	11.6	10.47	0.69	0.98	2.9	31.4	7.8	41	19.1	9.2
RHA10207	451350	6578500	1	6	20.5	4.49	0.81	1.44	1.7	22.8	14.8	38	36.5	12.4
RHA10208	451400	6578500	1	7	17.5	1.95	0.53	0.86	1.3	58.3	6.7	65	116	38.6
RHA10222	452100	6578500	1	12	26.2	2.38	0.99	1.73	3.7	28.8	9.8	58	50	16.8
RHA10229	452450	6578500	1	8	50	6.76	0.86	2.17	2.5	77.9	17.1	105	135.3	34.8
RHA10231	452550	6578500	1	25	32.2	4.39	0.58	1.46	1.5	83.9	11.1	74	109	27.3
RHA10232	452600	6578500	1	27	21.5	2.8	0.62	1.27	1.1	68.7	7.7	59	81.5	22
RHA10235	452750	6578500	1	24	12.3	1.5	0.32	0.55	0.6	31.8	4.8	29	35.2	11
RHA10236	452800	6578500	1	21	20.6	2.37	0.45	0.89	1	50.4	8.8	53	67.5	18.1
RHA10239	452950	6578500	0.9	26	19.9	2.21	0.35	0.84	0.9	42.2	6.9	45	72.5	15.9
RHA10243	453150	6578500	1	16	13.8	1.66	0.33	0.9	1	61.3	8.3	73	72	63.6
RHA10250	453500	6578500	1	18	21.2	2.8	0.29	0.58	0.8	106	5.7	130	64.6	34.7
RHA10251	453550	6578500	1	7	19.2	7.42	0.36	0.77	1.1	74.9	10.4	66	57.1	20.5
RHA10252	453600	6578500	0.3	8	15.4	3.51	0.39	0.56	0.8	89.8	7.4	87	84.6	24.9
RHA10253	453650	6578500	1	5	12.7	2.01	0.54	0.66	0.9	95.6	7	62	78.3	22.4
RHA10254	453700	6578500	1	3	26.3	2.48	0.47	0.89	1.2	131.4	10.1	62	126	37.1
RHA10255	453750	6578500	1	6	24.5	4.46	0.63	0.89	1.2	116.4	19.8	89	125.7	33.3
RHA10256	453800	6578500	1	6	26.9	4.78	0.66	1.48	1.4	88	12.3	72	121.7	36.1
RHA10258	450700	6578200	1	5	18.6	5.62	0.54	1.26	1.4	45.6	13.6	63	54.2	12.4
RHA10260	450800	6578200	1	3	16.4	4.03	0.56	1.32	1.1	36.6	17	57	40.8	10.4
RHA10261	450850	6578200	1	2	13.2	10.47	0.45	0.73	1.1	35.8	9.6	61	50.3	14
RHA10262	450900	6578200	1	2	19.2	6.84	0.54	0.7	1.2	46.9	9.7	59	59.3	17.7
RHA10264	451000	6578200	1	3	24	4.27	0.54	1.04	1.4	55.6	10	86	100.8	22.3
RHA10266	451100	6578200	1	8	22.4	3.24	0.5	1.02	1.5	62.2	10.3	92	90.2	21.2
RHA10268	451200	6578200	1	7	20.2	3.85	0.51	1.12	1.3	44.5	13.8	61	67.4	16.6
RHA10269	451250	6578200	1	4	30	4.92	0.69	1.41	2.2	51.6	14.8	84	92.2	21.5



Sample_ID	Easting	Northing	Depth	Au	Li	Cs	Та	Be	Sn	Cu	Pb	Zn	Ni	Co
	MGA51	MGA51	m	ppb	ppm	ppm	ppm	ppm	ppm	ppm	ppm	ppm	ppm	ppm
RHA10270	451300	6578200	1	2	32.2	5.79	0.84	1.56	2.4	55.3	18.2	75	92.8	24.8
RHA10271	451350	6578200	1	3	23.6	7.64	0.8	1.58	2	14.5	9.3	28	27.7	16.2
RHA10274	451500	6578200	0.9	13	26.6	4.78	0.8	1.97	2.7	16.4	9.1	40	37.6	23.7
RHA10275	451550	6578200	0.6	3	22.4	2.37	0.95	1.93	3.5	16	8.4	30	34.3	21.5
RHA10276	451600	6578200	0.8	4	17.8	2.2	1.03	1.8	2.7	16.3	8.2	30	33.9	17
RHA10277	451650	6578200	1	5	15.6	5.09	1.12	1.31	2.5	12.2	7.4	36	23.7	15.7
RHA10278	451700	6578200	1	5	24.9	3.27	0.75	1.91	2.4	19.4	8.8	31	41.8	16.6
RHA10279	451750	6578200	1	3	20.4	2.34	0.87	1.52	2.6	18.3	11.4	33	39.4	15.7
RHA10280	451800	6578200	1	6	23.8	3.78	0.89	1.76	2.5	21.2	9.7	37	45.6	19.2
RHA10281	451850	6578200	1	7	23.7	2.88	0.66	1.76	2.4	24.2	8.6	32	46.3	17.9
RHA10283	451950	6578200	0.6	6	28.1	2.88	0.82	1.65	2.4	27	9.9	39	53.8	17.7
RHA10295	452550	6578200	1	8	16.6	2.04	1.46	0.83	0.8	49.1	7.4	39	42	10.2
RHA10296	452600	6578200	1	8	39.5	4.87	1.48	1.79	1.8	70.9	12	84	117.2	30.9
RHA10334	451300	6577900	0.6	5	24.7	8.8	0.86	1.82	2.5	26	10.2	62	37.5	14.4
RHA10336	451400	6577900	1	13	15.8	10.26	0.66	1.06	1.9	47	10.2	56	31.4	10.5
RHA10341	451650	6577900	1	4	24	2.68	0.9	1.8	2.8	25	10.3	35	51.9	17.8
RHA10342	451700	6577900	1	9	18.9	2.28	0.98	1.58	3.4	22.2	7.5	40	38.2	19.6
RHA10345	451850	6577900	1	4	17.6	2.2	0.46	1.91	1.6	15.1	14.9	30	32.2	11
RHA10351	452150	6577900	1	7	28.6	3.68	1.19	1.39	1.9	36.7	12.3	65	77	17.9
RHA10358	452500	6577900	1	9	40.8	5.04	0.7	1.72	1.8	76.8	12.7	93	120.2	29.9
RHA10363	452750	6577900	1	9	47	2.13	0.4	0.6	1.1	37.8	6.1	36	48.7	13.9
RHA10370	453100	6577900	0.7	20	22.8	1.84	0.43	0.73	1.2	37.9	6.5	23	87.3	13.8
RHA10371	453150	6577900	0.5	23	12.3	1.26	0.26	0.49	0.7	38.8	3.9	16	44.3	7.9
RHA10372	453200	6577900	0.3	31	15	1.67	0.35	0.51	0.8	52.3	5.1	29	75.1	10.5
RHA10373	453250	6577900	1	5	10.4	1.77	1.55	0.62	0.8	37.6	8.2	31	53.9	8.6
RHA10375	453350	6577900	1	7	18.1	1.87	0.37	0.87	1.2	60	8.5	101	140.1	30.4
RHA10379	453550	6577900	1	6	27.6	2.92	1.21	1.03	1.1	74.8	7.6	78	150.8	34.2
RHA10380	453600	6577900	1	6	17.3	1.59	0.44	0.75	0.8	53.6	6.4	57	95.6	41.9
RHA10384	453800	6577900	1	6	19	1.66	0.42	0.91	1.3	94	8.4	108	102.1	37.9
RHA10387	450750	6577600	1	2	27.2	4.28	0.65	1.23	1.7	47.5	15.6	79	105.1	26.7
RHA10393	451050	6577600	1	4	18.6	3.46	0.34	0.61	0.9	38.4	8.2	116	81.4	16.7
RHA10394	451100	6577600	1	6	15	2.39	0.28	0.53	0.8	97.1	4.9	56	45	20.2
RHA10397	451250	6577600	1	4	23.2	2.54	1.03	1.65	2.8	17.6	7.6	48	44.7	21.5
RHA10398	451300	6577600	1	3	21	2.34	2.05	1.77	2.9	13.3	7	30	37.6	16
RHA10399	451350	6577600	1	6	29.1	4.34	0.79	1.83	3.2	19.4	8.4	34	58.5	17.9
RHA10402	451500	6577600	1	3	29.5	7.66	0.71	1.84	2.4	13.2	7.9	31	27.6	16.4
RHA10403	451550	6577600	1	5	20.6	6.05	0.77	2.14	2.1	14.2	9.6	29	33.3	12.5
RHA10404	451600	6577600	1	5	23.7	2.92	0.94	1.75	2.6	20.6	8.5	29	45.1	18.1
RHA10406	451700	6577600	1	6	24.1	3.05	0.71	1.86	2.4	18.2	9.5	28	54.5	19
RHA10407	451750	6577600	1	5	28.4	2.69	0.89	1.99	3.1	24.4	10.4	36	63.6	23.9
RHA10415	452150	6577600	1	5	31.5	4.62	0.71	1.6	2.1	47.7	15.7	72	101.9	24.5
RHA10416	452200	6577600	1	3	30.1	4.38	0.74	1.5	2.1	45.8	15.3	70	97.7	23.3
RHA10418	452300	6577600	1	5	36.8	4.65	0.67	1.74	2	56.6	13.8	78	110.5	28.2
RHA10419	452350	6577600	1	4	41.3	5.53	0.64	1.9	1.9	72.5	14.6	99	135.2	37.5



Sample_ID	Easting	Northing	Depth	Au	Li	Cs	Ta	Ве	Sn	Cu	Pb	Zn	Ni	Co
	MGA51	MGA51	m	ppb	ppm	ppm	ppm	ppm	ppm	ppm	ppm	ppm	ppm	ppm
RHA10426	452700	6577600	1	2	28.4	2.81	0.97	1.28	1.5	38.5	14.5	59	83	18.1
RHA10440	453400	6577600	1	10	27.8	3.57	0.52	1.38	1.6	81.1	11.8	77	113.3	35.4
RHA10441	453450	6577600	1	14	18.5	2.56	1.4	0.91	1.2	54.7	8.1	53	69.1	19.1
RHA10449	450650	6577300	1	9	27.6	5.8	0.57	1.35	1.6	64.5	13.8	84	102.5	25
RHA10453	450850	6577300	1	8	31.3	5.78	0.64	1.4	1.7	56.7	14	90	115.1	23.5
RHA10454	450900	6577300	1	7	24.7	5.87	0.56	1.14	1.5	54.9	12.5	87	104.8	22
RHA10455	450950	6577300	1	12	10.2	1.25	0.41	0.57	0.7	64.2	3.6	75	32.8	36.4
RHA10456	451000	6577300	1	7	13.2	11.03	0.3	1.08	1	33.4	10.4	45	30	9.6
RHA10459	451150	6577300	1	7	15.6	2.14	0.45	0.56	2.3	255	3.1	34	70.6	30.1
RHA10464	451400	6577300	1	11	24.9	2.96	0.59	2.11	1.9	16.6	9.1	25	43.5	13.5
RHA10467	451550	6577300	1	14	27.3	2.56	0.4	1.11	1.3	103	8.2	64	86.2	45
RHA10470	451700	6577300	1	28	27.3	4.35	0.75	1.67	2.2	20.7	7.9	35	41.4	16.7
RHA10471	451750	6577300	0.7	19	24.9	3.09	0.65	2	2	19.5	10.7	23	35.4	12.4
RHA10472	451800	6577300	1	22	24.6	3.19	0.78	2.01	2.6	19.8	11.9	30	42.4	15.1
RHA10473	451850	6577300	1	19	26.3	2.2	0.66	2.06	3.3	21.9	9.4	38	47.7	23.8
RHA10479	452150	6577300	1	20	13.8	1.64	0.5	1.31	1.8	15.7	7.3	59	39.5	14.9
RHA10480	452200	6577300	1	6	29.6	4.57	0.69	1.51	2.1	42.6	14.3	71	91.9	23.4
RHA10481	452260	6577300	1	6	36.4	5.19	0.66	1.82	2.1	59.1	15.4	85	115.6	30.3
RHA10483	452350	6577300	1	21	14.8	1.92	0.43	0.87	1.2	30.2	7.1	31	43.4	11.5
RHA10484	452400	6577300	1	26	14.1	1.83	0.41	0.74	1.1	29.8	7.3	30	43.3	11.3
RHA10485	452450	6577300	1	34	12.6	1.5	0.43	0.65	1.3	30.2	7.3	27	38.3	8.8
RHA10486	452500	6577300	1	44	8.1	0.94	0.26	0.42	0.6	24.1	4.1	16	25.8	7.3
RHA10487	452550	6577300	1	29	8.7	0.91	0.2	0.44	0.6	26.1	4	18	29.9	7.8
RHA10488	452600	6577300	1	25	19.1	2.13	0.48	1	5.1	44.7	9.7	48	65.9	17.2
RHA10490	452700	6577300	1	23	28.3	3.64	0.56	1.38	1.7	65	13	75	105.8	28.3
RHA10492	452800	6577300	1	23	25.3	3.02	0.46	1.23	1.4	69	10.2	62	89.3	23.2
RHA10493	452850	6577300	1	21	24.5	3.01	0.47	1.15	1.4	68	10.1	61	85.2	22.9
RHA10497	453050	6577300	1	24	17	1.78	0.51	0.76	1	45.6	7.9	41	58.9	17.1
RHA10501	453250	6577300	1	12	17.9	1.66	0.33	0.88	0.9	38.8	8.1	39	70.3	35.8
RHA10504	453400	6577300	1	5	41.5	2.95	2.15	1.63	1.5	48.3	13.2	55	80.3	19.1
RHA10506	453500	6577300	0.4	10	27.8	2.9	1.12	1.31	1.5	53.6	12.3	54	85	17.8
RHA10510	453700	6577300	1	8	24.4	2.65	0.46	0.92	1.4	85.6	9.3	91	90.8	30
RHA10512	453800	6577300	1	8	24.5	2.8	0.62	1.09	1.4	91.4	10.3	94	109	33.3
RHA10551	452550	6577000	1	24	16.2	1.82	0.41	0.85	1	37.3	7.7	34	48.6	13.3
RHA10559	452950	6577000	1	17	27.7	2.56	1.99	1.17	1.1	44.6	9.4	46	58.3	16.6
RHA10561	453050	6577000	1	20	16.1	1.82	0.44	0.69	0.8	38.7	7.6	35	46.4	11.7
RHA10562	453100	6577000	1	10	27.2	3.33	0.63	1.36	1.6	47	14.2	63	81.9	20.5
RHA10566	453300	6577000	1	7	32.2	2.95	1.22	1.24	1.5	49.5	12.4	61	82.6	19.3
RHA10569	453450	6577000	1	22	16.7	1.36	0.3	0.52	0.7	38.6	5.4	27	42.2	11.8
RHA10575	453750	6577000	1	6	16.9	2.38	0.32	0.78	0.8	62.3	6.9	65	100.5	42.3
RHA10610	452300	6576700	1	5	34.3	4.4	0.64	1.61	1.9	65.1	14.3	84	111.8	30.3
RHA10611	452350	6576700	1	4	30	3.73	0.72	1.49	1.8	52.8	15.6	78	96.9	27.8
RHA10616	452600	6576700	1	24	9.9	0.97	0.35	0.58	0.6	29.8	5	22	33.7	13.1
RHA10617	452650	6576700	1	7	22.5	2.53	0.72	1.25	1.4	38.9	14.2	52	70.1	20.6



Sample_ID	Easting	Northing	Depth	Au	Li	Cs	Та	Be	Sn	Cu	Pb	Zn	Ni	Co
	MGA51	MGA51	m	ppb	ppm	ppm	ppm	ppm	ppm	ppm	ppm	ppm	ppm	ppm
RHA10626	453100	6576700	1	33	13.7	1.13	0.24	0.5	0.6	34.9	5.1	25	32.2	10.2
RHA10630	453300	6576700	1	6	33.5	3.82	0.58	1.33	1.8	79.4	13.4	91	111	30.8
RHA10631	453350	6576700	1	7	30.2	3.48	0.54	1.28	1.6	89.9	12.1	90	107.8	28.9
RHA10637	453650	6576700	1	6	13.9	1.68	1.22	0.62	1.6	46	8.3	43	49.8	11.3

Table 1. Significant results (>95% threshold values) from the deep soils programme. Gold (>19 ppb Au), lithium (>41.5 ppm Li), Cs (>6.21 ppm Cs), Ta (>0.98 ppm Ta), Be (>1.99 ppm Be), Sn (>2.3 ppm Sn), Cu (>89.9 ppm Cu), Pb (>13.4 ppm Pb), Zn (>84 ppm Zn), Ni (>116.2 ppm Ni) & Co (>34.2 ppm Co).

Next Steps

- Completion of the Roe Hills North Deep Soils Programme
- Aeromagnetic interpretation of the Roe Hills Project
- Mineralisation review of all gold, copper, zinc, nickel-cobalt occurrences
- Drill preparation for the Black Cat & Crystal Palace anomaly



About Kairos Minerals

Kairos Minerals (ASX:KAI) owns 100% of the flagship 1.1 Mozs **Mt York Gold Project** that was partially mined by Lynas Gold NL between 1994 and 1998. Kairos has recognized that the resource has significant potential to grow further from its current 1.1 Moz base. Pre-feasibility work will progress rapidly underpinned by the resource expansion work that will collect important information for metallurgical testwork, mining and process engineering to determine viability and optimal pathway to develop a sustainable, long-lived mining project. Current resources at a 0.7 g/t Au cutoff grade are shown in the table below.

	Indicated				Inferred		Total			
Deposit	Tonnes	Au	Ounces	Tonnes	Au	Ounces	Tonnes	Au	Ounces	
	(MT)	(g/t)	(kozs)	(MT)	(g/t)	(kozs)	(MT)	(g/t)	(kozs)	
Main Trend	11.02	1.26	446	12.26	1.15	452	23.27	1.20	899	
Iron Stirrup	1.18	1.81	69	0.63	1.66	34	1.81	1.76	102	
Old Faithful	1.73	1.19	66	1.19	0.96	38	2.93	1.1	103	
Total	13.93	1.30	581	14.08	1.15	523	28.01	1.23	1,104	

Kairos has recently discovered spodumene-bearing pegmatites adjacent to the Mt York Gold Project and is evaluating their potential to become part of a value-adding lithium project into the future.

Kairos's 100%-owned Roe Hills Project, located 120km east of Kalgoorlie in WA's Eastern Goldfields, comprises an extensive tenement portfolio where the Company's exploration work has confirmed the potential for significant discoveries of high-grade gold, nickel and cobalt mineralization. Kaiors has also discovered a 2,600m long Li-Cs-Rb soil anomaly in an exciting and emerging lithium province that will be drill-tested.

This announcement has been authorised for release by the Board.

Peter Turner Zane Lewis

Managing Director Non Executive Director

For Investor Information please contact:

Paul Armstrong Read Corporate 0421 619 084

COMPETENT PERSON STATEMENT:

The information in this report that relates to Exploration Results or Mineral Resources is based on information compiled and reviewed by Mr Mark Falconer, who is the Exploration Manager and a full-time employee of Kairos Minerals Ltd and who is also a Member of the Australian Institute of Geoscientists (AIG). Mr Falconer has sufficient experience that is relevant to the style of mineralisation and type of deposits under consideration and to the activity which they are undertaking to qualify as Competent Persons as defined in the 2012 Edition of the 'Australasian Code for Reporting of Exploration Results, Mineral Resources and Ore Reserves.' (the JORC Code 2012). Mr Falconer has consented to the inclusion in the report of the matters based on their information in the form and context in which it appears.

The Mineral Resources were first reported in the announcement dated 30 August 2022 ('Announcement'). The Company confirms that it is not aware of any new information or data that materially affects the information included in the Announcement and, in the case of estimates of mineral resources, that all material assumptions and technical parameters underpinning the estimates continue to apply and have not materially changed.



Appendix A - JORC Code, 2012 Edition – Table 1

Section 1 Sampling Techniques and Data

Criteria	JORC Code explanation	Commentary
Sampling techniques	 Nature and quality of sampling (eg cut channels, random chips, or specific specialised industry standard measurement tools appropriate to the minerals under investigation, such as down hole gamma sondes, or handheld XRF instruments, etc). These examples should not be taken as limiting the broad meaning of sampling. Include reference to measures taken to ensure sample representivity and the appropriate calibration of any measurement tools or systems used. Aspects of the determination of mineralisation that are Material to the Public Report. In cases where 'industry standard' work has been done this would be relatively simple (eg 'reverse circulation drilling was used to obtain 1 m samples from which 3 kg was pulverised to produce a 30 g charge for fire assay'). In other cases more explanation may be required, such as where there is coarse gold that has inherent sampling problems. Unusual commodities or mineralisation types (eg submarine nodules) may warrant disclosure of detailed information. 	 A total of 572 individual soil samples were collected from soil horizons at between 0.1 to 1.0m depth using a low-impact Kanga. The samples were collected on east-west sample lines (perpendicular to the geological strike) that are spaced 300m apart; samples were collected at 50m spaces between samples on each line. The samples were sieved -80 mesh in the field and submitted to Intertek Laboratory in Perth. Sample points were selected to try to avoid areas of transported alluvium All sieves and sample collection tools were cleaned thoroughly between sample sites Samples were collected by Kairos field technicians and geologists supported by contract staff on an <i>ad hoc</i> basis All samples underwent four acid digest for low-level gold and multi-element analysis by laboratory codes 4A-Li/MS48 (ICPMS finish). Gold was determined using fire assay of a 50g charge with ICP-OES finish (FA50/OE04)
Drilling techniques	Drill type (eg core, reverse circulation, open-hole hammer, rotary air blast, auger, Bangka, sonic, etc) and details (eg core diameter, triple or standard tube, depth of diamond tails, facesampling bit or other type, whether core is oriented and if so, by what method, etc).	No drilling is reported
Drill sample recovery	 Method of recording and assessing core and chip sample recoveries and results assessed. Measures taken to maximise sample recovery and ensure representative nature of the samples. Whether a relationship exists between sample recovery and grade and whether sample bias may have occurred due to preferential loss/gain of fine/coarse material. 	No drilling is reported
Logging	Whether core and chip samples have been geologically and geotechnically logged to a level of detail to support appropriate Mineral Resource estimation, mining studies and	Basic nature of sample depth and geological information of coarse fraction was collected routinely



Criteria	JORC Code explanation	Commentary
Sub- sampling techniques and sample preparation	 metallurgical studies. Whether logging is qualitative or quantitative in nature. Core (or costean, channel, etc) photography. The total length and percentage of the relevant intersections logged. If core, whether cut or sawn and whether quarter, half or all core taken. If non-core, whether riffled, tube sampled, rotary split, etc and whether sampled wet or dry. For all sample types, the nature, quality and appropriateness of the sample preparation technique. Quality control procedures adopted for all sub-sampling stages to maximise representivity of samples. Measures taken to ensure that the sampling is representative of the in situ material collected, including for instance results for field duplicate/second-half sampling. Whether sample sizes are appropriate to the grain size of the material being sampled. 	 The soil samples were sieved in the field to -80 mesh (200 micron) and collected in individual, uniquely identified paper packets and sent to Intertek Laboratory in Perth for further processing and analysis via Intertek in Kalgoorlie The sample size was appropriate for the selected methods of gold and base metal analysis at Intertek. The samples were dried and pulverised to 95% passing 75um, prior to gold and multi-element analysis
Quality of assay data and laboratory tests	 The nature, quality and appropriateness of the assaying and laboratory procedures used and whether the technique is considered partial or total. For geophysical tools, spectrometers, handheld XRF instruments, etc, the parameters used in determining the analysis including instrument make and model, reading times, calibrations factors applied and their derivation, etc. Nature of quality control procedures adopted (eg standards, blanks, duplicates, external laboratory checks) and whether acceptable levels of accuracy (ie lack of bias) and precision have been established. 	 Certified Reference Material (CRM) 'standards' were used for gold, lithium and other elements consistent with the target elements CRMs were inserted at a frequency of 1 CRM to every 40 soil samples in sequence Quality Assurance-Quality Control (QAQC) measures were also adopted by the laboratory using internal standards The soil samples were submitted to independent certified laboratory Intertek in Perth for sample preparation and analysis for gold and multi-element analysis by method FA50/OE04 and 4A-Li/MS48 respectively FA_50 refers to fire assay of a 50g sample charge and ICP-OES finish for gold. 4-acid digest and ICPMS finish with emphasise on lithium and associated elements and base metals was implemented (4A-Li/MS48). The samples are reconnaissance surface samples and the methods selected for anomaly detection are considered appropriate and optimal QAQC checks include routine assessment of the CRM's recommended value for the majority of elements to the analytical method used All CRM values passed and the data confirmed and imported into the company's database
Verification of sampling and assaying	 The verification of significant intersections by either independent or alternative company personnel. The use of twinned holes. Documentation of primary data, data 	 All data is received and stored securely in digital format in the Company's database. Data is routinely imported into ioGAS software and processed to identify significant 'anomalies' Data anomalies are recognised and reviewed in



Criteria	JORC Code explanation	Commentary
	 entry procedures, data verification, data storage (physical and electronic) protocols. Discuss any adjustment to assay data. 	relation to all other factors including geology and sample type
Location of data points	 Accuracy and quality of surveys used to locate drill holes (collar and down-hole surveys), trenches, mine workings and other locations used in Mineral Resource estimation. Specification of the grid system used. Quality and adequacy of topographic control. 	 Kairos' soil samples were surveyed by handheld GPS with an accuracy of +/- 5m. All location data are in MGA94 Zone 51 (GDA94).
Data spacing and distribution	 Data spacing for reporting of Exploration Results. Whether the data spacing and distribution is sufficient to establish the degree of geological and grade continuity appropriate for the Mineral Resource and Ore Reserve estimation procedure(s) and classifications applied. Whether sample compositing has been applied. 	 The soil sampling program was conducted on 300m line spacing by 50m sample interval. The sample line & grid geometry was designed to accentuate soil anomalies that may be north-south in extent (as expected) and parallel to the geological strike of the rocks.
Orientation of data in relation to geological structure	 Whether the orientation of sampling achieves unbiased sampling of possible structures and the extent to which this is known, considering the deposit type. If the relationship between the drilling orientation and the orientation of key mineralised structures is considered to have introduced a sampling bias, this should be assessed and reported if material. 	The soil sampling was undertaken across the strike of the known geology and structures within the project areas.
Sample security	The measures taken to ensure sample security.	 The sample chain of custody is managed by Kairos. All samples were collected in the field at the project site in unique number-coded bags/secure labeled poly weave sacks by Kairos' geological and field personnel. All samples were delivered directly to the responsible laboratory or associated carrier by Kairos personnel before being transported to the laboratory in Perth WA for final analysis.
Audits or reviews	The results of any audits or reviews of sampling techniques and data.	No review or audits have been conducted

Section 2 Reporting of Exploration Results

Criteria	JORC Code explanation	Commentary
Mineral tenement and land tenure status	 Type, reference name/number, location and ownership including agreements or material issues with third parties such as joint ventures, partnerships, overriding royalties, native title interests, historical sites, wilderness or national park and environmental settings. The security of the tenure held at the 	 The Roe Hills project consists of nineteen granted Exploration Licenses: E28/1935, E28/2117, E28/2118, E28/2548, E28/2585, E28/2593-E28/2597, P28/1292-P28/1300 inclusive. Kairos is not aware of any existing impediments nor of any potential impediments which may impact ongoing



Criteria	JORC Code explanation	Commentary
	time of reporting along with any known impediments to obtaining a licence to operate in the area.	exploration and development activities at the project site.
Exploration done by other parties	Acknowledgment and appraisal of exploration by other parties.	 No significant past work has been carried out for lithium exploration in the past in the northernmost quadrant of E28/2585 Previous surface soil samples were collected over other parts of E28/2585 and were reported to the ASX on 9 November 2022 (see KAI ASX announcement entitled 'Additional significant lithium targets identified at Roe Hills Project, Eastern Goldfields, WA')
Geology	Deposit type, geological setting and style of mineralisation.	 Regional Geology The Roe Hills Project lies across Granite-Greenstones of the Archaean Yilgarn Craton. The Yilgarn Craton is composed of greenstone and sediment units which have been deformed by tight isoclinal folds during the intrusion of diapiric granites. The mineralisation targets are intrusion/shear zone-hosted Au deposits and LCT pegmatite deposits (lithium)
Drill hole Information	 A summary of all information material to the understanding of the exploration results including a tabulation of the following information for all Material drill holes: easting and northing of the drill hole collar elevation or RL (Reduced Level – elevation above sea level in metres) of the drill hole collar dip and azimuth of the hole down hole length and interception depth hole length. If the exclusion of this information is justified on the basis that the information is not Material and this exclusion does not detract from the understanding of the report, the Competent Person should clearly explain why this is the case. 	No drilling was completed
Data aggregation methods	 In reporting Exploration Results, weighting averaging techniques, maximum and/or minimum grade truncations (eg cutting of high grades) and cut-off grades are usually Material and should be stated. Where aggregate intercepts incorporate short lengths of high grade results and longer lengths of low grade results, the procedure used for such aggregation should be stated and some typical examples of such aggregations should be shown in detail. The assumptions used for any reporting 	Not applicable



Criteria	JORC Code explanation	Commentary
	of metal equivalent values should be clearly stated.	
Relationship between mineralisation widths and intercept lengths	 These relationships are particularly important in the reporting of Exploration Results. If the geometry of the mineralisation with respect to the drill hole angle is known, its nature should be reported. If it is not known and only the down hole lengths are reported, there should be a clear statement to this effect (eg 'down hole length, true width not known'). 	Not applicable
Diagrams	Appropriate maps and sections (with scales) and tabulations of intercepts should be included for any significant discovery being reported These should include, but not be limited to a plan view of drill hole collar locations and appropriate sectional views.	 Lithium and gold deep soil anomaly maps are shown on Figures 2 and 5 of this report respectively.
Balanced reporting	Where comprehensive reporting of all Exploration Results is not practicable, representative reporting of both low and high grades and/or widths should be practiced to avoid misleading reporting of Exploration Results.	 All exploration results have been reported without grade cuts All results have been imported into ioGAS software and checked for quality control Lithium results have been colour-coded using the 'Progressive' reporting methodology which divides the data into percentile bins based on 30, 60, 80, 90, 95 and 98% cut-offs All elemental relationships through correlation coefficients for all multi-element data is reviewed systematically, especially lithium and associated pathfinder elements of Be, Cs, Ga K, Rb, Sn, Ta & Tl have been reviewed along with Box & Whisker plots Tantalum results are considered accurate but there is a possibility that total digest of this element has not occurred and therefore total elemental levels are not reported Anomaly maps for the various elements have been reviewed and compared along with radiometric, magnetic and geological maps to determine likely significance of soil anomalies in relation to subsurface bedrock geology
Other substantive exploration data	Other exploration data, if meaningful and material, should be reported including (but not limited to): geological observations; geophysical survey results; geochemical survey results; bulk samples – size and method of treatment; metallurgical test results; bulk density, groundwater, geotechnical and rock characteristics; potential deleterious or contaminating substances.	Other relevant and meaningful data has been previously reported to the ASX on 9 November 2022 (see KAI ASX announcement entitled 'Additional significant lithium targets identified at Roe Hills Project, Eastern Goldfields, WA')
Further work	The nature and scale of planned further work (eg tests for lateral extensions or depth extensions or large-scale step-out drilling).	 These 572 results are part of a 6,000 sample programme over the northern part of the Roe Hills tenement package particularly targeting lithium and associated mineralisation, gold



Criteria	JORC Code explanation	Commentary
	Diagrams clearly highlighting the areas of possible extensions, including the main geological interpretations and future drilling areas, provided this information is not commercially sensitive.	 and other base metal deposits Once the programme is completed, results will be reviewed with the likely outcome of infill sampling and RC drill planning Aboriginal Heritage Protection Agreement in progressing well with the Native Title Claimant group and heritage surveys will be undertaken prior to RC drilling